

## Contact

David Bills Senior Associate dbills@hassell.com.au

HASSELL Level 5 70 Hindmarsh Square Adelaide SA Australia 5000 T +61 8 8203 5222 F +61 8 8203 5200 © June 2010

HASSELL Limited ABN 24 007 711 435

## Content

Section		Page
01	_Introduction	1
02	_Understanding One Tree Hill	S
03	_Community Consultation	23
04	_Framework Strategies	28
05	_Urban Design Framework	32
06	_Implementation	49
07	_Conclusion	56

# **Appendices**

i	Appendix A
	Strategy-Actions Matrix
ii	Appendix B
	Community Consultation
	Session One Presentation
iii	Appendix C
	Community Consultation
	Session One Feedback
iv	Appendix D
	Community Consultation
	Session Two Posters
V	Appendix E
	Community Consultation
	Session Two Feedback
vi	Appendix F
	Image References





## 1.1 Executive Summary

This Urban Design Framework has been prepared for the township of One Tree Hill by HASSELL for City of Playford as part of the BLUEPRINT Townships initiative for One Tree Hill, Angle Vale and Virginia. The Urban Design Frameworks are the important first step in the ongoing BLUEPRINT Townships project for council.

Urban design is the term used to describe thinking about and designing the arrangement, appearance and function of towns, suburbs and cities. Urban design thinking and projects are just as important and relevant for small country towns and suburbs as for large district centres or the centre of cities. As urban design is about the places we live and work in, urban design is important to everyone. The aim of an Urban Design Framework (UDF) is to stimulate positive change and set out a long term strategic vision for a place. UDF's provide ideas and strategic directions on the future of an area. Key components are specific recommended actions and projects to achieve the strategic vision. Urban Design Frameworks assist Councils in guiding future development, establishing land use policies and the strategic implementation of capital works improvement projects.

The project involved a number of stages including:

- \_Analysis of the strategic and planning context and the existing urban \_ Housing mix- elderly & young form of the townships
- \_Engagement with the community, elected members and council officers to gather feedback on identified issues and opportunities
- \_Development of a draft framework ideas and review and refinement with community, elected members and council officers input
- \_Preparation of a final Urban Design Framework report for presentation to council and the community for comment

The project is the result of the combined efforts of the project team, the City of Playford project working group and the essential input of the community participants, elected members and other specialist council staff.

At the commencement of this project the South Australian Government had released the draft of the 30-year Plan for Greater Adelaide for public consultation. The final plan was released in mid February during the community consultation stage of the project. Specifically for One Tree Hill the 30 Year Plan does not identify any growth areas in the vicinity of One Tree Hill. The Plan indicates One Tree Hill is surrounded by areas of High Environmental Significance and Metropolitan Open Space made up of the existing Hills Face Zone, including the Mount Lofty Ranges Watershed. The project team responded to the final 30 Year Plan by addressing this new State Government Policy in the Urban Design Framework strategies and actions.

In undertaking the analysis of One Tree Hill's strategic and planning context and the character of the existing town a number of key issues and opportunities were identified to be discussed and addressed. In no particular order these are:

- Infrastructure Provision
- \_No public transport
- \_Shopping mix and prosperity
- \_Pedestrian and cyclist movement
- \_Considering township boundary changes
- \_Existing high amenity and township character
- \_Surrounding Hills Face Zone and nearby Watershed Zone
- \_Community facilities and services
- Tourism activities



#### 2 1.1 Executive Summary

Participation by community members was an invaluable input into this project. The interests of local residents, land and business owners were evident by the great turn outs to both community sessions. The community was invited to input into the project during the analysis and ideas stage to enable the project team to draw on the precinct identifies an area that has plays a particular role in the local communities intimate knowledge of One Tree Hill and learn about their aspirations for the future. This first session provided valuable feedback, detailed information and ideas that informed the project team's development of a draft urban design framework. Community review and feedback at the second session assisted in understanding participants opinions of the draft proposal and refining the ideas. The feedback received from the second community about zones. session demonstrated the large majority of respondents were supportive of the draft ideas and that the project team was on the right track.

## Urban Design Framework

The analysis and community consultation stages of the project identified key issues and opportunities to be considered and addressed in thinking about developing an Urban Design Framework to guide the future of One Tree Hill. These many issues and ideas have been synthesised into six high level strategies that set the vision for the future of One Tree Hill. It is these six strategies that all the individual actions within the framework are working together to achieve over time.

## Framework Strategies:

- \_Retain Existing Town Boundaries
- \_Underpin with Coordinated Infrastructure
- \_Facilitate Prosperous & Attractive Main Street
- \_Quality & Safe Connections
- \_Recreation & Community Facilities
- \_Enhance Town Character & Identity

### Precinct Plan and Actions

To provide a structure to the Urban Design Framework the project study area for One Tree Hill has been divided into five precincts. Each physical form of the town, or has similar existing characteristics or for which a consistent aim or vision has been identified in the Strategies. The identified precincts are a organising tool in this document only and are not recommended 'zones' for the Development Plan although some precinct boundaries have been informed by understanding the existing development plan and some may influence future decisions

The identified precincts are:

- \_Blacktop Road Precinct
- \_McGilp Road Precinct
- \_Sport and School Precinct
- Western Residential Precinct
- Eastern Residential Precinct

The actions identified across the precincts will be achieved in various different ways. As urban design is about the physical elements of a place many actions ultimately result in either council construction works or influencing what someone else (e.g a property owner) constructs.

## 1.1 Executive Summary

## **Key Projects**

Key Projects are construction works that can make a big contribution to the lives of the community, the character of a town & encourage private development or encourage visitors to stop or stay longer. Key Projects are usually of a reasonable scale and in a location that is important to the whole town rather than smaller more local actions ,that while important, won't have a great influence on the broader town. The three key projects for One Tree Hill have been selected to achieve change across a range of important urban design issues including town centre vibrancy, quality connections and town identity.

## Key Project A: Blacktop Road Streetscape Upgrade

\_The aim of this project is to enhance the main street as the central place of activity, pedestrian movement, shopping, informal socialising and town character. Key aims are improve the identity and appearance of the centre and the experience for pedestrians, while facilitating safe traffic movement and convenient parking

## Key Project B: Town Gateways Project

\_The aim of this project is to improve the quality of the arrival, particularly for pedestrians and cyclists and well as enhancing the appearance and character of One Tree Hill and strengthen its identity as a unique township.

### Key Project C: McGilp Road Streetscape Upgrade

\_The aim of this project is to improve the safety for pedestrian, particularly for children and also effectively manage the mature trees and stormwater

## Implementation

To assist in effective implementation of the framework actions each action has been considered in terms of what type or types of activities are needed to achieve the action. Often actions will involve more than one step or activity to work towards the end aim. Identifying these sub steps upfront will mean appropriate planning and time frames can be applied to an action to ensure it is achieved over time. As the framework is made up of multiple actions across the identified precincts it is important to clearly priorities these. It is important to recognise that while Council will drive the implementation of the urban design framework, other key stakeholders play very important roles in contributing to the realisation and success of specific actions.

The aim of this Urban Design Framework is to stimulate positive change and set out a long term strategic vision for One Tree Hill that builds on the positives of the existing town. This Urban Design Framework is a key document for Council in guiding future development, establishing policies and the strategic implementation of capital works improvement projects for One Tree Hill. It is an important first step in the ongoing BLUEPRINT Townships initiative. Commitment from Council to implementing the framework, along with involvement from key stakeholders such as state government, the community, business and land owners is fundamental to translating the framework from the page into a physical reality on the ground for One Tree Hill.



3

### 4 1.2 Overview

This report encapsulates the Urban Design Framework prepared for the township of One Tree Hill by HASSELL for City of Playford as part of the BLUEPRINT Townships initiative . The introduction section explains the project background, aims and approach taken by the project team. Section two summaries all the analysis undertaken to understand the strategic and planning context of One Tree Hill and the urban form of the town as it is today. Section three outlines the process and feedback resulting from the community consultation component of the project. Sections four and five cover the Urban Design Framework itself, including the high level strategies and detailed precinct actions and the key projects that have been identified as part of the framework. Section six focuses on how the Urban Design Framework can be implemented by prioritising the actions. The report is also supported by a number of relevant appendices.

The aim of the report is to explain the project process and the key inputs as well as succinctly and clearly articulate an Urban Design Framework that can act as the key document for council in making decisions and undertaking future planning and design work in One Tree Hill

## 1.3 Background

Northern Adelaide is undergoing significant change. In the last ten years there has been considerable residential and retail expansion along with increased provision of industrial land and a growing recognition of the importance and employment generating capacity of horticultural activities. Transport projects such as the Northern Expressway and Northern Connector are altering transport patterns in the north providing high speed access, particularly for heavy vehicles. Other projects such as the proposed Intermodal at Direk, expansion of the Bolivar pipeline, Playford North regeneration project and a major expansion of military facilities and personnel at Edinburgh should facilitate further economic growth and opportunities.

As such, Playford's population is expected to grow and could increase by an additional 90,000 persons by 2036. A clear challenge is to continue to improve economic prosperity as well as providing an affordable housing and lifestyle mix for all. The three townships in the City of Playford, One Tree Hill, Virginia and Angle Vale and offer different opportunities for residential and economic activity taking into account local context and community aspirations. The 2009 -10 Council Plan states that Playford will seek to "Manage future visioning for townships and facilitate strategic planning for future long term development". This series of three Frameworks forms an important step in this process.

## 1.4 The Project

The City of Playford has initiated a BLUEPRINT Townships Project and appointed HASSELL to prepare Urban Design Frameworks for the townships of One Tree Hill ,Virginia and Angle Vale. The Urban Design Frameworks are the important first step in the ongoing BLUEPRINT Townships project for council.

Urban Design is the term used to describe thinking about and designing the arrangement, appearance and function of towns, suburbs and cities. Urban Design thinking and projects are just as important and relevant for small country towns and suburbs as for large district centres or the centre of cities. As urban design is about the places we live and work in, urban design is important to everyone and everyone has something to contribute. 'Urban Design Frameworks' (UDF's) are projects supported by both local councils and the state government and have been undertaken in many other towns and suburbs around SA and interstate. This project is funded by City of Playford and Department of Planning and Local Government through the Places for People Programme.

The aim of an Urban Design Framework (UDF) is to stimulate positive change and set out a long term strategic vision for a place. UDF's include integrated analysis of the planning and design context and existing issues & opportunities and provide ideas and strategic directions on the future of an area. Key components are specific recommended actions and projects to achieve the strategic vision. Urban Design Frameworks assist Councils in guiding future development, establishing land use policies and the strategic implementation of capital works improvement projects.

## 1.5 Project Approach and Methodology

The project involved a number of stages including:

- \_Analysis of the strategic and planning context and the existing urban form of the townships
- \_Engagement with the community, elected members and council officers to gather feedback on identified issues and opportunities
- \_Development of a draft framework ideas and review and refinement with community, elected members and council officers input
- \_Preparation of a final Urban Design Framework report for presentation to council and the community for comment
- \_The project is the result of the combined efforts of the project team, the City of Playford project working group and the essential input of the community participants, elected members and other specialist council staff.

HASSELL project team:

David Bills

Sky Allen

Anthony Gatti

with input from

Jeremy Wood

Chris Melsom

Alun Chapman

City of Playford project working group:

Keith Davis

Greg Pattinson

Paul Johnson

Rachel Paterson

Cate Atkinson

**HASSELL** 

5

# 01\_\_\_\_ Introduction

# 6 **1.6 Study Area**

The core study area comprises the existing township of One Tree Hill. Its immediate surrounds were also considered to understanding the context of the township.

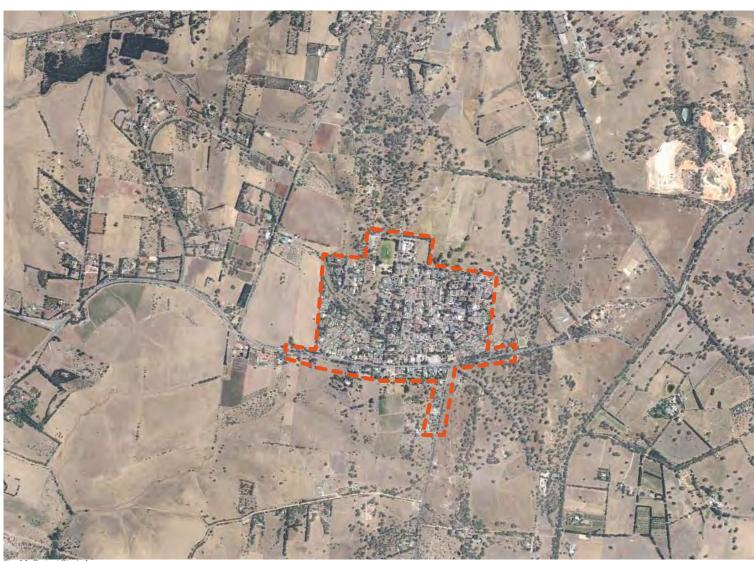


Fig. 1.1\_Project Study Area

### 1.7 Previous Consultation

In recent times, there have been a number of local and regional strategies or documents prepared that impact on all three townships. In accordance with best practice, the City of Playford engaged with the community to identify their views. This means that previous community feedback exists to help inform the current Framework engagement process. Key themes of priorities and issues for each township derived from previous consultation include (in no particular order):

- \_Existing zoning and lack of infrastructure limits development
- \_Population growth character, extension of township boundary?
- \_Lack of public transport
- \_Lack of infrastructure such as gas and mains sewerage
- \_Lack of services such as surgery, ATM, childcare / preschool and local shops
- \_Lack of affordable housing

### Consultation for the draft 30 Year Plan

In mid 2009, the State Government published the draft 30 Year Plan for consultation. The City of Playford responded to this engagement process in late September. The Council's submission outlined that:

- \_Population growth is essential for the sustainability of both Virginia and Angle Vale, including the long term viability of Virginia's town centre
- \_Virginia should expand north and south in the corridor between Port Wakefield Road and the Port Augusta-Adelaide railway line increasing population up to 23,000 persons
- \_Angle Vale should expand north to the Gawler River, south to Curtis Road and east to the Northern Expressway increasing population up to 20,000 persons
- \_All three townships lack key services, including community facilities, public transport, high schools and accessible health services.

  These services should be integrated and keep pace with dwelling construction. Models of governance should be explored to ensure delivery.
- \_Horticulture is integral in planning for the Virginia area



7



## 2.1 Strategic and Planning Context

## South Australian Strategic Plan

The South Australian Government, in responding to world trends and influences and to position our state for the future, has prepared the South Australian Strategic Plan. The Plan articulates six objectives intended to guide the future of the state over the medium to long term. These focus on prosperity, wellbeing, sustainability, creativity, communities and opportunities. Of particular note, Target T1.22 seeks an increase in South Australia's population to 2 million by 2050, with an interim target of 1.64 million by 2014.

## Strategic Infrastructure Plan for South Australia 2005-2006

The Strategic Infrastructure Plan for South Australia was prepared by the Department for Transport, Environment and Infrastructure in order to guide new infrastructure investment by government and the private sector over the next 5 and 10 years. It is also used to improve the management and use of the state's existing infrastructure assets. The four broad aims of

the Strategic Infrastructure Plan are:

- To coordinate infrastructure planning and construction across the State
- To pursue more efficient and competitive infrastructure systems
- \_To pursue and promote sustainable development through sound planning and use of infrastructure
- \_To meet future infrastructure demands in a timely and innovative manner

## Metropolitan Adelaide **Industrial Land Strategy**

The Industrial Land Strategy provides a review of supply and demand of industrial land within the metropolitan region ensuring that there is an adequate supply of development ready land available when required.

The government has identified three Strategic Industrial Areas which, based on their economic importance to the state, should be afforded long term protection from incompatible or competing uses. One of these major strategic industrial areas includes Edinburgh Park which is located to the south of the new

Northern Expressway. While, the Industrial Land Strategy does not identify land beyond the metropolitan region, it shows a high concentration of existing and future industrial land within the northern section of Adelaide.

## The 30 Year Plan for Greater Adelaide

At the commencement of this project in January 2010 the South the Greater Adelaide area. Australian Government had released the draft of the 30-year Plan for Greater Adelaide for public consultation. The final plan was released in mid February during the community consultation stage of the project. The Plan for Greater Adelaide aims to set regional targets for housing and population growth over the next 30 years. Furthermore, it will provide targets for jobs needed to sustain population targets, provide strategies to respond to climate change, identify transit corridors, growth precincts and land use priorities and identify areas for conservation and protection. It will be the primary document to set policy and principles for local government strategic plans,

Section 30 reviews and Development Plans.

The premise for the Plan is that, as a result of growth in, amongst others, mining, defence and education in South Australia over the next three decades, the State's population will increase by up to 600,000 residents, resulting in a demand for almost 250,000 additional dwellings in

The Plan segments Greater Adelaide into 7 regions with the City of Playford located in 'Northern Adelaide'. Relevant policies and targets include:

- \_80% of existing urban character largely unchanged
- \_70% of all new metropolitan housing within established areas by end of Plan life
- \_Maintain or improve primary production's share of economic activity in Greater Adelaide (protect 375,000 sqm)
- \_Provide for limited expansion of key townships and sufficient other new growth areas for a 15-25 year supply of land
- \_Make specific provision for employment lands in townships

The 30 Year Plan for Greater Adelaide also nominates areas of ecological significance. One Tree Hill is located in close proximity to such areas. Map D1 shows that One Tree Hill is located within the Mount Lofty Ranges Watershed and is situated in close proximity to areas of High Environmental Significance. Furthermore, One Tree hill is located in the Hills Face Zone.

The City of Playford's consultation submission to the State Government confirmed support for the Plan including key directions. The Council also outlined support for township growth, particularly Virginia and Angle Vale.



## 2.1 Strategic and Planning Context

10

# City of Playford Council Plan (2009-2013)

The Council Plan identifies the City of Playford's priorities over a 4-year period, defines its key strategic response and provides an annual budget to fund activities and therefore, it communicates Council's contribution to the realisation of the community vision, contained within the Playford Community Plan.

As a preamble the Plan states that "The recently released draft Plan for Greater Adelaide will shape how our City develops over the next 30 years. In response the Council will develop its position on what our City should look like when it is fully developed. In all probability it will provide for quite significant expansion of our townships which will require comprehensive master planning of these expanded urban communities"

The Plan identifies a series of key goals and objectives, including economic prosperity. Under this collective banner, the Plan identifies the need for strategic planning to accommodate population growth, visioning and management of the townships and the provision of sewerage to townships and growth areas.

# The City of Playford Population Vision (2005)

This Vision was prepared as the first step in articulating a strategic vision about population growth in Playford.

The Vision provides a proactive response to the State Government's Prosperity through People Vision (achieving a population of 2 million by 2050). It seeks to form a strategic approach to ensure the Council can facilitate appropriate development and prosper without detriment to the existing environment, community and its values. This work has projected a population increase for Playford alone from 68,650 persons to 91,400 persons by 2016, an increase of 22,750 persons (forecast.id, Population Vision for City of Playford, 2003, 8) based on current local growth rates, land availability and current dwelling approvals.

Playford considered three

population growth scenarios and considered it most likely that the population could double to around 130,000 people by 2050. This rate of growth is unlikely to be accommodated within existing available land at current dwelling low densities. For the City of Playford, appropriate strategies and will need to be developed and implemented. This may include promoting a variety of housing styles and densities. advocating a holistic review of the existing urban growth boundary (including township boundaries) and increasing dwelling densities.

## Water Proofing Northern Adelaide

Metropolitan Adelaide's northern region includes the adjoining Councils of Playford, Salisbury and Tea Tree Gully.

The Water Proofing Northern Adelaide Project is the region's commitment to ensure future growth is sustainable and water is used as effectively as possible, it is a coordinated plan to Water Proof Northern Adelaide and sustain the region. It seeks to ensure northern Adelaide's 300,000 residents have potable and 'fit for purpose' water, while at the same time reducing Adelaide's reliance on the scarce resources of the River Murray.

This is to occur through reduced consumption, better management of existing systems and the use of pioneering technologies not yet in use anywhere in the world.

## Metropolitan Open Space System (MOSS)

The Hills Face Zone constitutes a major part of the Metropolitan Open Space System (MOSS) as is shown on map D7 in the 30 Year Plan for Greater Adelaide. The significance of the MOSS has not changed since the Planning Strategy for Metropolitan Adelaide, which was released in 2007. The main difference between these two strategic documents, is the classification of areas as high environmental significance. Due to the fact that there is land rated as having high environmental significance, in close proximity to One Tree Hill this further restricts potential development in the area.

# 2.1 Strategic and Planning Context

# **Metropolitan Context**

One Tree Hill is located approximately 22 kilometres from the Adelaide CBD and is one of three townships in the City of Playford. The remaining two; Angle Vale and Virginia, lie to the west approximately 8 and 20 kilometres respectively.

One Tree Hill is located in the foothills of the Mount Lofty Ranges positioned northeast of the Parra Wirra Reservoir. The township is surrounded by grazing and agricultural activities.

One Tree Hill is not identified in the 30 Year Plan as an area for urban expansion.

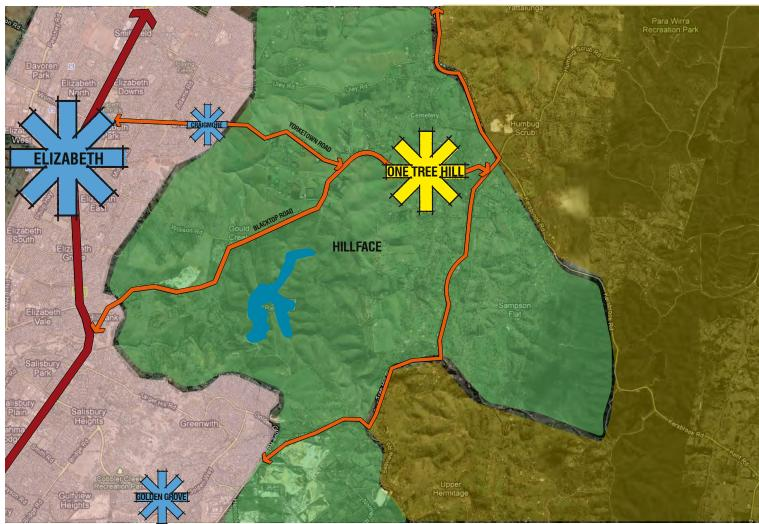


Fig. 2.1\_One Tree Hill's Context

# 12 **2.1 Strategic and Planning**Context

## City of Playford Development Plan

One Tree Hill comprises a Country Township Zone (70 hectares) and a Town Centre Zone (0.7 hectares).

The Country Township Zone generally contemplates lower density residential development along with other land uses such as recreational, education and community facilities. The Town Centre Zone seeks a village shopping character with small scale development and retention of original buildings.

Overall, the zones seek:

- \_Retention of heritage buildings
- \_Enhanced streetscape along Black Top Road and McGlip Road
- \_Allotments between 1800 sqm and 2000 sqm
- \_Generous street setbacks
- \_Low intensity commercial and Small scale retail development

The township is surround by the Hills Face Zone on all sides. In addition, all land south of the township lies within Mount Lofty

Ranges Watershed Policy Area 31.

## Hinterland Development Plan Amendment (DPA)

The City of Playford recently undertook consultation on a Township and Hinterland Development Plan Amendment (DPA). The intent of this DPA was to prepare a set of Objectives and Principles of Development Control to guide future development and built form in the three townships.

Key outcomes sought were:

- \_Consistency of policies
- \_Updated Structure Plans
- \_40 m vegetated buffers around the townships

The DPA was withdrawn from consultation in late 2008 due to considerable public concern regarding policies, in particular the proposed buffers.

In March 2009, the Council resolved not to proceed with the DPA. A revised DPA may be prepared following completion of this Framework.

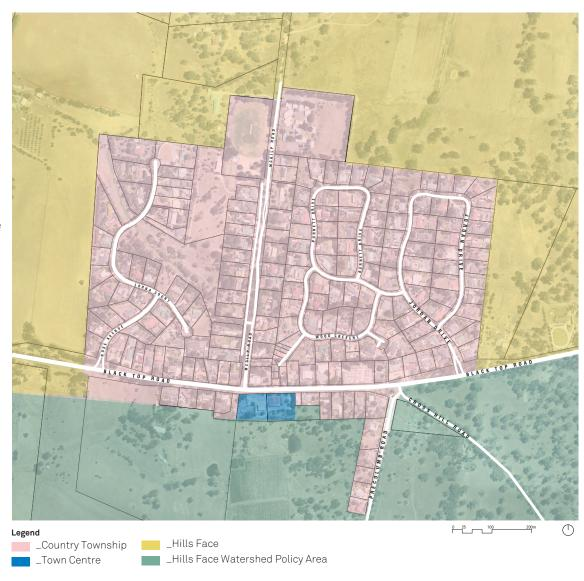


Fig. 2.2\_Existing Development Plan Zoning

## 2.2 Character

# 2.2.1 Land Use & Economic Activity

One Tree Hill is characterised by its dominant residential land use plus educational and small scale service and retail activities.

Commercial activity is positioned along Black Top Road, comprising a small local centre, service trade premises/auto repairs and a CFS Station. The small centre serves only local daily needs and passing traffic.

The primary school and recreation and sport centre are located at the northern edge of the township on McGilp Road.

There are approximately 210 residential allotments in the township with the significant majority being large (1800 sqm plus) containing detached dwellings plus ancillary buildings. Other than two vacant blocks currently for sale there is very limited subdivision or new housing opportunities.

### **Key Features**

- \_Low density housing on large, single allotments
- \_Centre with post office, real estate agent and a pub/bottle shop
- \_One Tree Hill Primary School and Oval (includes sports centre)
- \_One Tree Hill Church and Cemetery

## **Key Issues**

- \_Commercial activity is minimal and residents commute to work outside of the town
- \_Limited retail and food and drink choice attracts few visitors
- \_Low diversity in housing types restricts choice for all life stages

- \_Reinforce and enhance town centre with complementary uses that can attract tourists such as artist studio/galleries or B&Bs
- \_Create quality street 'front doors' and connections between existing key uses



Fig. 2.3\_Existing Land Use

### 14 **2.2 Character**

## 2.2.2 Built Form & Heritage

The original township was first established in the 1850's and within a few years included a church, general store and post office. Today a number of older buildings remain grouped along Black Top Road in an identifiable historic cluster. This mix of heritage buildings positively contributes to its character of the township.

The heritage buildings on Black Top Road intermingle with simpler, low level retail and commercial buildings mostly built in the last 30 years.

The entry statement to McGilp Road is a notable feature and works well in its context.

The majority of housing in the township also dates from the 1970's onwards and they are generally well kept on large, landscaped allotments

## **Key Features**

- \_Church and Cemetery
- \_Institute and War Memorial
- \_Original cottages along Black
  Top Road
- \_Mix of more recent detached dwellings set back from street frontage

## **Key Issues**

\_Central shops buildings being setback from the street and dominated by car parks undermines nearby heritage buildings

- \_Enhance the broader streetscape of Blacktop Road to build on the new landscaping in front of the Institute building
- \_Enhance the landscape setting of the heritage church and cemetery
- \_Influence any future redevelopment of sites along Blacktop Road to deliver quality built form that addresses the street



Fig. 2.4\_Building Footprint and Heritage









## 2.2 Character

# 2.2.3 Landscape Character & Open Space

Landscape and open space are central to One Tree Hill's character and the valued lifestyle of its residents. Its location at the crest of rolling farmland hills creates a memorable approach to the town and provides many wide long views across the countryside.

Within the township, particularly the western side, the significant open space corridor brings the open treed paddock character right into the residential neighbourhood.

Throughout the town the large blocks with mature landscaped gardens and a consistent absence of front fences creates a strong character in the local residential streets.

## **Key Features**

- \_Many large trees, particularly eucalypts throughout the streets, open spaces and gardens of the town
- \_Open space corridor, oval & school grounds
- \_Farmland paddocks on all sides

## **Key Issues**

- \_Ensuring open space corridor landscape is sustainable and maintainable
- \_Managing bush fire risks
- \_Maintaining clear distinction between farming character and township

- \_Enhance and frame views from edge of town
- \_Enhance the existing open spaces and oval
- \_Continuing the existing sections of tree avenues by under grounding powerlines









#### 16 2.2 Character

### 2.2.4 Movement & Access

Black Top Road forms the main entries into the township from the west and east It carries approximately 3200 vehicles (average annual daily traffic). Black Top Road is single lane in either direction with good surface bitumen. The Road has a footpath to the southern side along with regular street tree planting. On street parking is available on both sides of the carriageway.

McGlip Road the other key local street linking the main street to the oval and school. It is single lane in either direction, however, it contains no line marking or footpath. A series of looped roads and cul-de-sacs (forming two distinct residential neighbourhoods) connect onto Black Top Road. Pedestrians, vehicles and cyclists share the road space in these subdivisions. Pedestrian only links and open space provides cross township connections. Commercial premises are adequately served by off and on street car parking.

## **Key Features**

- \_Blacktop Road
- \_McGilp Road
- \_Pedestrian links through open space

## **Key Issues**

- \_Overhead powerlines limit opportunities to enhance Black Top Road particularly for pedestrian and cycle movement \_Pedestrian safety on McGlip
- road and at key points in residential streets
- \_No cycle pathways
- \_No public transport

## **Key Opportunities**

- \_Enhance pedestrian connectivity between key nodes and destinations including the Town Centre, School and Oval and the Church/Cemetery
- \_Improve pedestrian connectivity between residential streets and the School and Town Centre
- \_Minimise impact from traffic movement along Black Top Road to improve amenity and 'sense of place'







Fig. 2.6\_Movement

\_Pedestrian Activity Area

\_ Arrival Point \_\_Pedestrian Link

B \_Bus Stop- no bus service

### 2.2 Character

## 2.2.5 Community & Destinations

One Tree Hill is a small township set within the semi-rural/rural foothills on the eastern edge of the Council. The township itself is estimated to have a population of 700. The population of One Tree Hill (and the wider area) has increased by only approximately 7% (162 people) between 1996 and 2006.

The demographic profile for One Tree Hill has proportionately higher levels of income and tertiary education compared generally with the City of Playford area. The population profile indicates high levels of households comprised of two parents with school aged dependents.

The Recreation Centre including the oval, tennis courts, club rooms and playground are a community asset that encourages integration and identity.

Other community destinations within the town are the primary school and the shops and Institute building on Blacktop Road.

## **Key Features**

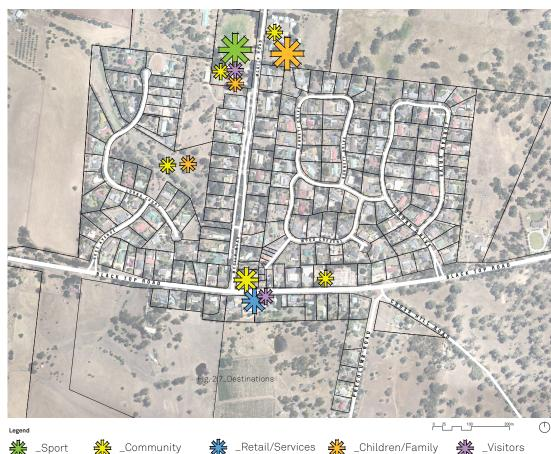
- \_One Tree Hill Primary School
- \_One Tree Hill Institute
- Oval and Recreation Centre

## Key Issues

- \_Desire within the community for additional services such as services and public transport versus small population making such services unviable at present.
- \_Limited housing diversity and choice - in particular 'lifetime' housing for older residents
- \_Destinations for older children

- \_Maintain and enhance the recreation centre as a community hub for people of all ages
- \_Public art to celebrate the community and its key places
- \_Enhance the main street as an important community destination that can also encourage visitors





























## 18 **2.2 Character**

## 2.2.6 Infrastructure

The township is serviced by electricity, gas and mains water. Mains water supply is supplemented by private rain water tanks and bore water. Waste water is managed through individual septic systems.

Stormwater is directed into open spaces for infiltration.
The Little Para Reservoir is located approximately 2 kilometres to the southwest of the township. Power supply is underground in the residential subdivisions however overhead powerlines are present along Blacktop Road

# **Key Issues**

\_Overhead powerlines on Blacktop Road that constrict pedestrian movement and detract from amenity \_Mains water pressure

- \_Under grounding of power lines along Black Top Road
- \_Direct stormwater to irrigate open space, oval and street planting













## 2.2 Character

### 2.2.7 Main Street

As part of the character analysis to understand One Tree Hill the 'main street' was examined in greater detail, reflecting its importance in the life and character of the town.

## **Key Features**

- \_Experience of travelling along Blacktop Road, with the town centre at the crest
- \_Institute Building and park
- \_McGilp Road 'gateway'
- \_Local Shops
- \_Church and cemetery

## **Key Issues**

- \_Differing quality of experience for pedestrians
- \_Vehicle movement, particularly driveways and parking at the shops
- \_Overhead powerlines impacting on street trees

- \_Under grounding of powerlines allowing street trees
- \_Overall streetscape upgrade to enhance main street and build on new park



Blacktop Rd Western Approach Northern footpath unshaded & restricted by power lines



McGilp Rd Intersection Central gateway to school and recreation facilities



Institute, playground & park Attractive community facilities centre piece of main street



Blacktop Rd Eastern Approach Lack of paths for pedestrians and strong tree avenue



Fig. 2.9\_Main Street Analysis



Blacktop Rd local shops Very wide driveway cross over, unshaded due to overhead powerlines above



Blacktop Rd local shops Private landscaping softens unshaded footpath



Blacksmith Inn Powerlines impact on trees future growth. Tall fence separates beer garden from street.



Blacktop Rd centre looking east Tall trees on northern side but powerlines restrict creating leafy main street



## 20 **2.3 Key Issues and Opportunities**

In undertaking the analysis of One Tree Hill's strategic and planning context and the character of the existing town a number of key issues and opportunities were identified. Often an issue can also be considered as an opportunity whereby new possibilities, improvements or potential are created.

In no particular order these are:

## Infrastructure provision

- \_ls there any issues with only septic to manage waste water in the town?
- \_What improvements might be needed to water infrastructure, particularly stormwater and harnessing this as a resource?
- \_The impact of overhead powerlines on Blacktop Road

## No public transport

- \_Impact on the community of the current lack of public transport
- \_Considering the viability of a service given the town's population and travel preferences of residents

## Shopping mix and prosperity

\_Considering the prosperity of local businesses, including turnover and how the urban design framework could contribute to a positive setting for local shops

## Pedestrian and cyclist movement

\_Considering key pedestrian routes and needed improvements \_Lack of bike lanes impacting on road safety

## Considering township boundary changes

- \_Restrictive zoning and planning controls affect immediate township surrounds
- \_Infrastructure capacity
- \_Mixed community attitudes towards township growth

## Housing mix- elderly & young

\_Currently limited options for elderly residents to 'down size' to smaller home within One Tree Hill and age in their local community or for young residents to purchase in the town

## Existing high amenity and township character

\_High amenity of the town is an asset to be protected and presents an opportunity for local businesses and community initiatives

## Surrounding Hills Face Zone and nearby Watershed Zone

\_Implications for the town of the sensitive environmental and strict planning controls

## Community facilities and services

\_Maintain existing excellent facilities for this size town such as the oval, tennis courts, clubrooms, institute building and new park.

### **Tourism activities**

\_Encourage and facilitate initiatives by local businesses and/or the community to encourage visitors which contributes to the viability of local shops within the community



# 03\_\_\_\_Community Consultation

# 22 **3.1 Community Consultation**Overview

Community Consultation is a central part of the project as outlined in the project approach.

The project team has reviewed previous community feedback to council to understand the history of key issues for people living and working in One Tree Hill.

The community was invited to input into the project during the analysis and ideas stage to enable the project team to draw on the local communities intimate knowledge of One Tree Hill and learn about their aspirations for the future.

This first session provided valuable feedback, detailed information and ideas that informed the project team's development of a draft urban design framework.

Community review and feedback at the second session assisted in understanding participants opinions of the draft proposal and refining the ideas.

# 3.2 First Consultation Session: Input and Ideas

On the 11th of February 2010, HASSELL on behalf of the City of Playford facilitated a community workshop at the One Tree Hill Town Hall. The community of One Tree Hill responded with 167 people attending the first workshop. It was an excellent attendance.

A set of three exercises was prepared for the first workshop. The first was a question, "What is your favourite thing about One Tree Hill?" An analysis of One Tree Hill, undertaken by HASSELL, was then presented to the community and the participants were asked to comment on and order the issues and opportunities raised in the analysis. The final exercise was to brainstorm ideas about One Tree Hill's future, the participants were asked to nominate what they would retain, change or introduce in One Tree Hill around different topics.

When asked what the resident's favourite things about One Tree Hill were, there were three answers which resounded from

the participants. These were, the friendly people and the community spirit, One Tree Hill's location and the fact it had a country feel and town character, yet it was also close to Tea Tree Plaza, Gawler and Elizabeth while not being too far from the city. Finally the large blocks provide 'room to move' and bring up the kids. Some of the other favourites were the sports groups and facilities, the trees and wildlife, the peace and quiet, the local businesses, the small town feel. the rural landscape, safety, the views, the feeling of space, the walking areas, the clear air, history, the local wineries and the monthly markets.

The key issues and opportunities presented by HASSELL, were largely agreed with and the top issues and opportunities decided by the participants were; considering township boundary changes was a hot topic with many participants concerned about this. Further issues identified were infrastructure provision, particularly mains water pressure and powerlines, no public transport, pedestrian and cyclist movement, community facilities and

services, existing high amenity and township character.

Task three provided the most interesting results. When asked about One Tree Hill's future, there were many people which offered similar suggestions. There was an overwhelming response to retain the country town character of One Tree Hill. There were many which wanted to keep the township boundaries as they are, retain the CFS warning system, keep the Institute as a focal point, retain walking and horse paths, keep the Tour Down Under, keep the monthly markets, retain the ANZAC day ceremony.

Many of the participants wanted to change several things throughout the town, the most mentioned were, underground the powerlines and change the traffic islands on Blacktop Road, upgrade the walking paths, extend the horse trails, improve McGilp Road, more bike lanes/ tracks. Some participants wanted to allow some growth to support businesses, retirement living and school. Other suggested changes were cemetery landscaping. improve the car parking and improve the town entrance and

signage.

When asked what they would like to introduce the participants said they would like retirement living so older people don't have to leave, better management of speed on Blacktop Road, better fire risk management, rural living in the Hills Face Zone, a public or community bus, stormwater management system, heritage tail and signs, skate/bike park for kids, better street trees, a local show or fair.

#### **Community Consultation** 03

## 3.3 Second Consultation Session: Presentation and Refinement

A draft Urban Design Framework, prepared by HASSELL, was presented at the One Tree Hill Institute on the 25th of February 2010. The draft Urban Design Framework was presented as a series of posters, accompanying these posters were key questions in which the participants were asked to write comments in response to the information provided on the posters. There were 140 attendees, all of which were asked to fill out a feedback form, HASSELL received 74 feedback forms and many comments on posters and to project staff. The participants were also presented three key projects and were asked to vote on which project they would like to see developed first. An analysis of the feedback forms provided these key facts: \_80% of respondents said they

- were either supportive or very supportive of the draft Key Strategies
- \_75% of respondents said they were either supportive or very supportive of the draft Structure Plan

\_80% of respondents said they were either supportive or very supportive of the Key Projects that were suggested as the most important for the town 70% of respondents would like to see the Blacktop Road Streetscape Upgrade as the first priority Key Project

The following is a summary of comments provided by the participants at the second community workshop in One Tree Hill. The comments are in response to the draft Urban Design Framework prepared by HASSELL.

Question 1 asked Taking into consideration the State Government 30 year growth targets established for One Tree Hill how supportive are you of the draft Key Strategies? An analysis of the feedback forms powerlines should be a high showed that 34% were very supportive, 46% were supportive, 11% were neutral. 3% were not supportive and 3% completely disagreed with draft key strategies prepared for One Tree Hill. Despite there being a majority of respondents supporting the key strategies the discourse surrounding growth

was divided. Many supported the no growth strategy for the town. However, there were also many responses supporting growth for One Tree Hill.

Question 2 asked Taking into consideration the State Government 30 year growth targets established for One Tree Hill how supportive are you of the overall structure plan? Results from this question showed that 18% were very supportive, 57% were supportive, 12% were neutral, 5% were not supportive and 1% completely disagreed. Similarly with the previous question there was a divided discourse surrounding growth in One Tree Hill. Other issues that were raised were the need for improvement of the school oval in order to increase use, under grounding of priority and the water supply to One Tree Hill needed to be improved.

Question 3 asked How supportive are you of the Draft Recommended Actions for each Precinct?

## Sport and School Precinct

Of the respondents, 78% were supportive, 14% were neutral and 7% disagreed with the draft recommendations. There were different opinions on the idea of a skate park. Improvement to the lighting and drainage of the school oval was raised.

### Western Residential Precinct

Results from this precinct showed that 74% were supportive, 19% were neutral and 3% were not supportive of the key recommendations. As with the previous questions discourse surrounding the subdivision or the extension of town boundaries was divided. Respondents agreed that the reserves and pathways were popular and needed to be upgraded and maintained better.

### Blacktop Road Precinct

Of the respondents, 84% were supportive, 8% were neutral and 5% disagreed with the draft recommendations. The main debate concerning this precinct was how to address traffic speed. There was support regarding aesthetic improvements along Blacktop Road as this would improve the safety of the area. There also support for

improvement in lighting and drainage.

## McGilp Road Precinct

Results from this precinct showed that 81% were supportive, 9% were neutral and 5% were not supportive of the key recommendations. There was wide support for improvements to footpaths and an increase in lighting on McGilp Road.

## **Fastern Residential Precinct**

Of the respondents, 69% were supportive, 20% were neutral and 11% disagreed with the draft recommendations. As with McGilp Road, there was support for the improvement of footpaths in the area and for the creation of a footpath on Precolumb Road.

### Town Centre Precinct

Results from this precinct showed that 88% were supportive, 7% were neutral and 3% were not supportive of the key recommendations. There is wide support for the upgrade of the town centre, there also needs to be a resolution of car-parking issues.

# 03\_\_\_\_Community Consultation

Question 4 asked How supportive are you of the key projects suggested as the most important for the town as a whole? The responses gathered from this question showed that 31% were very supportive, 49% were supportive, 7% were neutral, 3% were not supportive and 4% completely disagreed with the suggested key projects. Improving the streetscapes was a high priority for many of the respondents, while retaining the country feel. Making the town more child friendly was also important to several respondents.

## 3.4 Discussion of Key Issues

# Diverse opinion on changes to township boundaries

The primary issue at the community consultation session was that of changes to the boundaries of the town and subsequently some growth in population. This was raised by the project team as an issue for discussion but as the 30 year plan for Greater Adelaide has clearly identified no change to the option. boundary of One Tree Hill it was a discussion point only to allow all community members an opportunity to voice their opinion and was not an aim of council or the project team.

Feedback clearly indicated there is a diverse range of strong opinions on this issue.

Participants who were not supportive of any changes to town boundaries believe it would negatively impact on One Tree Hill's unique small town feel and character. They felt a small town has large blocks, generous setbacks and a functioning main street, and increasing the density will change the form and function

of the town. There were respondents who stated that residents have chosen to live in One Tree Hill because they are pursuing a particular lifestyle and that an increase in population will detrimentally affect their choice. Some participants also raised that expanding into the Hills Face will degrade the local natural environment and since One Tree Hill is located in an ecologically sensitive area, many believe that no-growth should be the only option.

Participants who were supportive of some change to town boundaries to allow some additional houses believe not allowing for growth in One Tree Hill is detrimental to the town as it will cause One Tree Hill to stagnate. Some participants expressed concern that the elderly and the young people have to leave town as there are no housing options for their life stages.

Participants who supported some growth argued that without an increased in population important services and facilities will not be attracted to the town, such as bus service, medical services, and maintaining viable mix of local shops. Some advocates for an increase in the population suggested a band of rural living allotments on the edge of the town would be in keeping with the existing town character.

This range of opinions shows there is considerable divergence of opinions in the One Tree Hill community, which was considered to be the likely result, but to date had not been specifically tested. It was a valuable exercise for people to be able voice their opinion and hear other people's perspectives, despite the resolution of any decision for or against growth.

24

#### 03 **Community Consultation**

## 3.5 Issues Raised outside of **Project Scope**

The summaries of the previous pages and the detailed record of feedback (see appendices) demonstrate the high level of interest from the One Tree Hill community in expressing their concerns and ideas on a range of issues.

Some points that were raised, while valid and important are outside of the scope of an urban design framework for the township and in some cases outside of the direct influence of Council. However these comments have been recorded for Council's reference. Some issues that were raised that are outside of the project boundary but are worth noting include resident concerns about safety at rural road intersections and safety for cyclists on the rural road network.

Some participants also expressed desire for services such as public transport and medical services. Other residents acknowledged the small population of One Tree Hill made the viability of these types of services difficult. These types of

issues are outside of the scope of 3.6 To Grow or Not to Grow? the project.

Bush fire Risk Management was also raised by some attendees. Bush fire Risk Management is an extremely important issue for One Tree Hill as it is in a high bush fire risk area. The project team has liaised with council's Bush fire Prevention Officer and integrated bush fire management issues into the urban design framework where relevant. It is important to emphasise however that many aspects of the management of bush fire risk are outside of the scope of this project. Bush fire Risk management is a shared responsibility between land owners and government organisations and all members of the One Tree Hill community are encouraged to review their approach to managing risk on their property and ensure they have a fire plan.

Section 4.2 of this report outlines the specific direction proposed as part of this Urban Design Framework. Whilst this study does not proposed to expand the existing township boundary, the issue of township growth within the Mt Lofty Ranges is recognised as not being limited to only One Tree Hill. Any proposed growth should be as a result of a coordinated review of townships across the Mt Lofty Ranges and undertaken across Local Government boundaries to ensure that consistency in decision making is applied.

## 3.7 How Community Consultation Informed the Final Urban **Design Framework**

Participation by community members was a invaluable input into this project. The interest of local residents, land and business owners was evident by the great turn outs to both community sessions.

The feedback received at the first community session provided confirmation on much of the project team's analysis and also identified specific issues and ideas that came from resident's intimate local knowledge of their town.

An example includes understanding the issues around vehicle movement and parking on Blacktop Road including concern about the parking lane islands and safety at school bus pick up/ drop off periods.

The feedback received from the second community session demonstrated the large majority of respondents were supportive of the draft ideas and that the project team was on the right track. Information was gathered

on participants opinions on key project priorities which reinforced the project team thinking that Blacktop Road is central to town life and character.

Feedback at the second session also identified specific actions that had not been picked up in the draft ideas such as reviewing lighting and irrigation at the oval.





# 04\_\_\_\_Framework Strategies

### 4.1 Introduction

The analysis and community consultation stages of the project identified key issues and opportunities to be considered and addressed by the Urban Design Framework to guide the future of One Tree Hill

These many issues and ideas have been synthesised into five high level strategies that set the vision for the future of One Tree Hill. The individual actions within the framework will work together to achieve these strategies over time.

## 4.2 Strategies

# 4.2.1 Retain Existing Town Boundaries

The 30 Year Plan for Greater Adelaide has set ambitious targets for growth for greater Adelaide, however One Tree Hill has been excluded from these targets. The State Government has not planned for this growth for a number of reasons.

One Tree Hill is at the centre of an ecologically sensitive area. It is surrounded by what the 30 year plan calls, significant open space, the MOSS and the Hills Face Zone. Consequently land adjacent to One Tree Hill has been classified as Environmentally Significant and Highly Environmentally Significant. The 30 Year Plan for Greater Adelaide states:

"Re-establishing biodiversity throughout the urban areas of greater Adelaide is important for restoring functioning ecosystems, minimising species loss and helping mitigate the effects of climate change. This puts an additional onus on the planning system to appropriately

contain development and ensure development impacts are minimised in sensitive areas " (DPLG, p. 127).

Furthermore, One Tree Hill is located in a Watershed Zone, meaning it is in a Water Supply Catchment area. The 30 Year Plan gives a policy for this area and states:

"Protect water supply catchments and the watershed by preventing high-risk development in catchments and watershed areas that are considered vulnerable associated with the Mount Lofty Ranges Watershed priority areas, and ensure that new developments have a beneficial, or at least neutral, impact on water quality in the watershed" (DPLG, p. 142).

Issues surrounding the protection of ecologically significant areas are given a high priority in the 30 Year Plan for Greater Adelaide. For this reason the areas surrounding One Tree Hill have been protected.

27

The City of Playford Development Plan designates all areas surrounding the One Tree Hill Township as being a High Bush fire Risk area. Objective 112 states Buildings and the intensification of non-rural land uses are to be directed away from areas of high bush fire risk. There are further Principles of Development Control supporting this objective which cover issues surrounding land division, development plan consent and building rules consent. The strictest regulations outlined in the document apply to the area in which the One Tree Hill Township is situated.

In recognition of these significant issues this framework proposes the retention of the existing town boundaries.

# **HASSELL**

# 04\_\_\_\_Framework Strategies

## 28 **4.2 Strategies**

# 4.2.2 Underpin with Coordinated Infrastructure

Infrastructure includes power, mains water, waste water management, storm water management, gas and telecommunications and internet capability.

Infrastructure that has the required capacity, is appropriately located and maintained over time is important to underpin the One Tree Hill township.

Under grounding existing power line infrastructure along the central section of Blacktop Road will accommodate street tree planting to improve the appearance and pedestrian amenity of this important street and improve vehicle sight lines from driveways.

There is opportunity to harness storm water management to irrigate open spaces and street trees. As One Tree Hill is located in a high bush fire risk area it is very important that in addition to council provided infrastructure each private property has considered and installed personal infrastructure and equipment to manage bush fire risk (e.g water tank, pump, etc).

# 4.2.3 Facilitate Prosperous & Attractive Main Street

The legibility, character, vibrancy and prosperity of any town's centre or main street is very important to any community and strongly influences overall town character. As One Tree Hill's main street Blacktop Road plays a fundamental role in town character. The central section of Blacktop Road at the shops and Institute building is a key community meeting place.

The central role Blacktop Road as the main street & local shopping centre should be reflected through a high quality streetscape upgrade This should include addressing the issue of vehicle speed & movement, including parking & driveways to ensure a safe & pedestrian friendly main street. Any future redevelopment of properties along the main street should also positively contribute to its character & role.

# 4.2.4 Quality & Safe Connections

'Connections' are routes for any form of getting around, by vehicle, public transport, walking, cycling, wheelchair, pram or even horse. 'Quality' encompasses the importance of connections being logical, safe, easy to move along, enjoyable and attractive. It also captures the importance of connections being of quality for all the different ways of getting around, not just cars.

Focusing on enhancing the safety & appearance of Blacktop Rd for all users: vehicles, pedestrians, cyclists is important. The introduction of a safe dedicated pedestrian and bike route along McGilp Road will reflect its importance as a link from the school and oval to Blacktop Road (including to access school buses).

Upgrading and extending walking and bike paths (and where appropriate horse) focusing on routes to important destinations will further create quality connections.

# 4.2.5 Recreation & Community Facilities

4.2 Strategies

The combination of the Institute Building and adjacent playground with the oval, tennis courts, club rooms, playground and primary school grounds means One Tree Hill has access to a great range of recreation and community facilities relative to its population. There are also a number of informal walking routes around the local streets and open space network that are utilised by many local residents.

It will be important to consolidate the great sport & community facilities in the town through ongoing maintenance & planning for long term improvements that ensure all ages are catered for (e.g. BMX bike track for older children) and create suitable venues for community initiated events (e.g local yearly fair).

# 4.2.6 Enhance Town Character & Identity

The character and identity of a town is formed from a combination of its history, its physical form and its community.

Town character isn't static, it changes over time and character can sometimes be influenced by negatives attributes as well as positive aspects of a town.

The community of a town are central to the town character and have the most capacity to influence character and to articulate what parts of town character they would like to project and what they might like to improve into the future.

One Tree Hill's character is formed from its physical location at the crest of the surrounding rolling farmland hills and the clear distinction between the edge of the town's residential and the surrounding countryside. The many large mature eucalypts, heritage buildings, long views and

large front gardens are also defining elements.

Future projects can work to strengthen One Tree Hill's existing character & amenity and explore opportunities to celebrate the community & its history through public art.

Utilise the Development Plan to ensure any potential private redevelopment in the town positively contributes to the local streetscapes and town character.

Highlighting the 'gateways' into One Tree Hill through streetscape elements will reinforce town boundaries and character and further signal to drivers to slow down in the town.





The role of an Urban Design Framework is to apply the high level Strategies to the physical urban form of One Tree Hill. The urban design framework brings together One Tree Hill as it is today and the future vision outlined in the Strategies.

Each individual action is intended to contribute to achieving one or more of the high level strategies. Refer to Appendix A (page X) for a table that nominates which strategies each action is contributing towards. The table illustrates that many individual actions are relevant to multiple strategic aims.

## 5.2 Concept Diagram

A Concept Diagram is a simple conceptual sketch that encapsulates the key elements of the urban design framework.

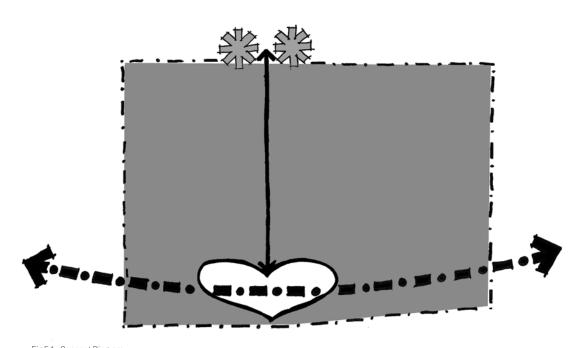


Fig 5.1\_ Concept Diagram

#### 32 **5.3 Precinct Plan**

To provide a structure to the urban design framework the project study area for One Tree Hill has been divided into five precincts. Each precinct identifies an area that has plays a particular role in the physical form of the town, or has similar existing characteristics or for which a consistent aim or vision has been identified for in the Strategies.

The identified precincts are a organising tool in this document only and are not recommended 'zones' for the Development Plan although some precinct boundaries have been informed by understanding the existing development plan.

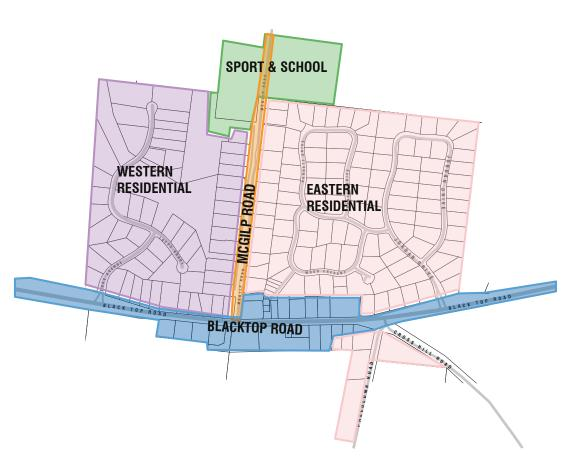
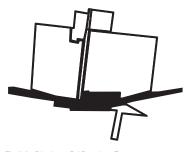


Fig 5.2\_ Precinct Plan

#### 5.4 Precinct Descriptions and Intents



 ${\sf Fig\,5.3\_Blacktop\,Rd\,Precinct\,Extent}$ 

### **5.4.1 Blacktop Road Precinct**

- \_As the main route to and through One Tree Hill Blacktop Road plays a very important role as the town 'gateway' and strongly influences town character
- \_The central section of Blacktop Road forms the traditional 'main street'. It Includes the established shops, Institute building & town green and also several commercial businesses, CFS, church & cemetery. Also includes a number of houses including local heritage listed cottages
- \_Enhance the central 'main street' to contribute to creating an attractive and prosperous local centre and key community meeting place
- \_Strengthen the role of the western and eastern 'ends' of Blacktop Road as gateways into One Tree Hill





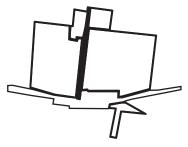


Fig 5.4\_ McGilp Rd Precinct Extent

## 5.4.2 McGilp Road Precinct

- \_McGilp Road is an important local street connecting the town centre on Blacktop Rd to the primary school & oval
- \_McGilp Rd has a strong character thanks to its many trees & hilly landscape
- \_Enhance the appearance & safety for all users to reflect its importance in the town





#### 5.4 Precinct Descriptions and Intents

5.4.3 Sport and School Precinct

- \_This precinct includes the primary school grounds & the community sports facility of the oval, tennis courts & club room
- \_This cluster of important facilities is a key destination& venue for community life
- \_Ensure the facilities are maintained & improved in the long term

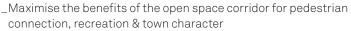




Fig 5.5\_ Sport and School Precinct Extent

## 5.4.4 Western Residential Precinct





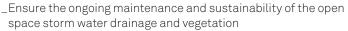








Fig 5.6\_ Western Residential Precinct Extent

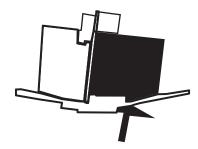
Fig 5.7\_ Eastern Residential Precinct Extent

#### 5.4.5 Eastern Residential Precinct

- \_This precinct includes established residential streets and an number of pedestrian link parks to the school & town centre
- \_There is also a small section of residential on Precolumb and Cross Hill Roads
- \_Maximise the benefits of the existing pedestrian links with improvements and/or ongoing maintenance







#### 5.5 Precinct Actions

### 5.5.1 Eastern Established Residential (ER) Actions

## ER.1 **Enhance Precolumb Road Pedestrian Route**

\_Construct a pedestrian footpath along the western verge \_Plant regular hardy street trees and encourage residents to 'adopt a tree' to improve survival rates

#### ER.2 Jordan Drive Pedestrian Route

\_Construct a pedestrian footpath along the western verge to provide a safe route, particularly when vehicles are passing

#### **ER.3 Local Park Improvements**

\_Introduce facilities such as bench seats and picnic table positioned for shade and the rural outlook to the north

### **ER.4 Pedestrian Link** Improvements

\_Upgrade the western end of the Pedestrian link from Burnett Drive to McGilp Road \_Involve local school and

community in improving the landscaping of the link between Burnett Dr and the Primary School grounds









\_Improve Footpath

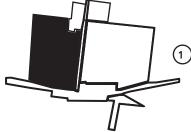
\_Enhance Pedestrian Link Footpath



\_Plant New Street Tree

\_Improve Local Park





#### 5.5.2 Precinct Actions: Western Established Residential (WR) **Actions**

WR.1

## Enhance Open Space Corridor Pedestrian Link to McGilp Road

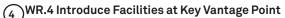
- \_Design and construct a formal path suitable for walkers, bikes and horses linking Lorna Ct to McGilp Rd
- \_Consider erosion and maintenance minimisation in material selection



Involve the school and/or community groups in planting the storm water overland flow to improve soil infiltration, biodiversity & landscape character



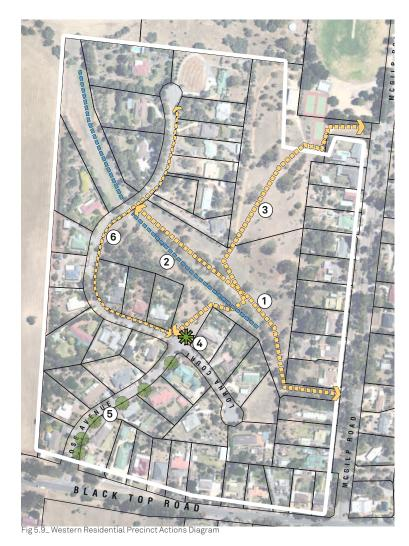
- \_Design and construct a formal path suitable for walkers, bikes and horses linking Lorna Ct to the oval and school beyond
- Consider erosion and maintenance minimisation in material selection



- \_Celebrate the outlook to the north from this vantage point by introducing bench seating, picnic table and potentially small play equipment.
- \_Include trees to provide shade and frame the view

## WR.5 Plant Shady Street Trees Along Rose Ave Footpath

- \_Plant regular hardy street trees along the existing footpath on the eastern verge and encourage residents to 'adopt a tree' to improve survival rates
- (6) WR.6 Construct Footpath along Lorna Courts eastern verge
  - \_Construct a footpath along the eastern verge to provide a safe pedestrian path along this windy street



#### Legend



\_Enhance Pedestrian

Link Footpath

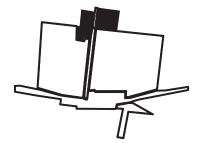
Management



\_Plant New Street Tree

\_Create Park Focal Point





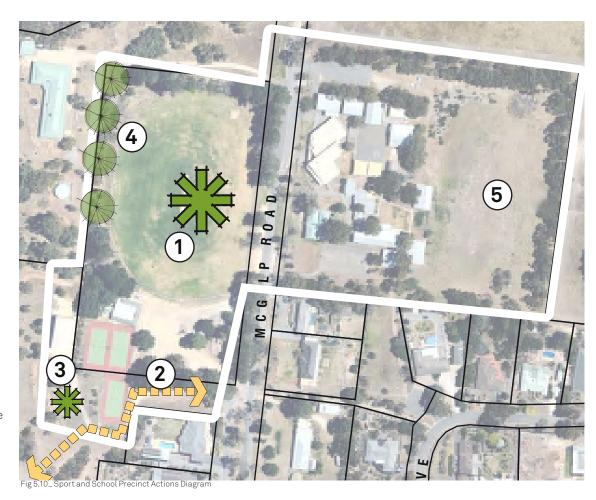
## 5.5.3 Precinct Actions: Sport & School (SS) Actions

# SS.1 Review Oval Drainage & Irrigation

\_Investigate current status of oval drainage & irrigation and consider viable options for improvements as necessary

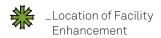
## 2 SS.2 Enhance Open Space Corridor Pedestrian Link to McGilp Road


\_Combine with action WR.3 to provide a path link along pedestrian desire lines past the tennis courts to McGilp Road and school beyond











## 5.5.3 Precinct Actions: Sport & School (SS) Actions

## SS.3 Introduce a BMX bike circuit to complement existing recreation facilities

- \_Consider the best location in proximity to existing facilities for a kid's BMX bike circuit
- \_Provides recreation activity, particularly for older children as part of the recreation mix of the sports facility





## 4)

## SS.4 Continue Shade Tree edge to Oval

\_Select suitable drought tolerant species that complement existing Pines to extend the border of trees and replace dead specimens





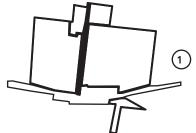
## SS.5 Review Car Parking Facilities

\_Review current car parking and develop options to improve safety, parking efficiency, dust/mud and lighting





38



5.5.4 Precinct Actions: McGilp Road(MG) Actions

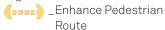
### MG.1 Key Project: McGilp Road Streetscape Upgrade (KP.C)

- \_Commission an Analysis and Design Project for McGilp Road that includes:
  - \_Undertaking a survey of all existing trees, including health
  - \_Constructing a safe pedestrian path along eastern edge
  - \_A strategy to manage mature vegetation
  - \_Management of storm water, including directing to irrigate existing vegetation where possible
- MG.2 Investigate Improving Multi use Trail along northern McGilp Rd to Gawler-One Tree Hill Road







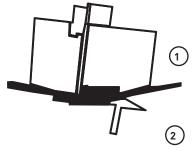




\_Key Point of Interaction Between Street,
Driveways and Pedestrians



40



## 5.5.6 Precinct Actions: Blacktop Road Precinct (BT) Actions

## BT.1 Key Project A: Blacktop Road Streetscape Upgrade

- \_Commission the design for a streetscape upgrade to Blacktop Road that can be delivered in stages
- \_See following page for further details

## BT.2 Key Project B: Blacktop Road Gateways

- \_Commission the design of gateway strategies for the western and eastern approach to One Tree Hill along Blacktop Road
- \_Consider combining the design commission with Key Project A as appropriate
- \_See page 42 for further details



Legend

\_Key Project B Scope

## 5.5.6 Precinct Actions: Blacktop Road Precinct (BT) Actions

#### Key Project A: Blacktop Road Streetscape Upgrade

- \_Commission the design for a streetscape upgrade to Blacktop Road that can be delivered in stages
- \_The scope of the streetscape design should include Blacktop Road between no. 16 to the west and the intersection with Cross Hill and Precolumb Roads to the east
- \_The aim of the project is to enhance the main street as the central place of activity, pedestrian movement, shopping, informal socialising and town character. Key aims are improve the identity and appearance of the centre and the experience for pedestrians, while facilitating safe traffic movement and convenient parking

## \_The design should include:

- \_Under grounding of power lines
- \_Review of existing trees to establish health and suitability
- \_Movement study that reviews and addresses safe pedestrian crossing, traffic speed, driveway access, parking, school bus locations (including the existing islands in the parking lane)
- \_Introduce new street trees, including potentially recreating an 'Avenue of Honour' with the original or replica plaques
- \_Quality footpaths along the length of both sides of the street
- \_Bench seats at key locations (e.g. adjacent to the shops and cemetery)
- \_Public art (possibly incorporated into functional street elements such as benches, bins, lighting etc) that celebrates the history and character of One Tree Hill



\_Example of sculpture, Horsham VIC



ig 5.13\_Key Project A; Blacktop Road Streetscape Upgrade Opportunities Diagram

05 25

41

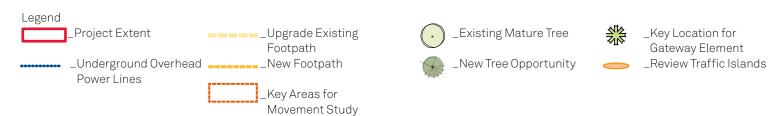








\_Examples of Streetscape Upgrades from left; Forster Vic, Bacchus Marsh Vic, Bacchus Marsh Vic and Mitchelton Qld



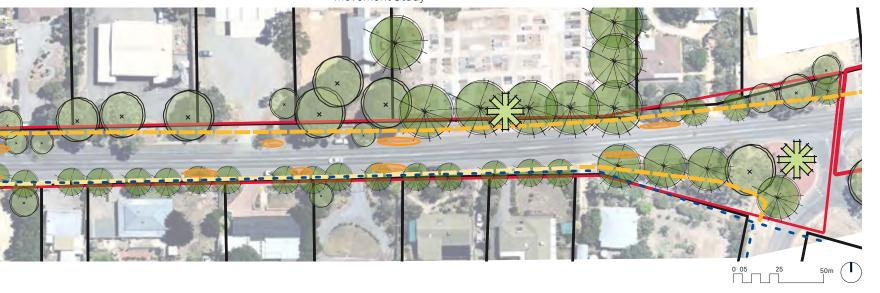




Fig 5.14\_ Blacktop Road today



Fig 5.15\_ Artist impression of how Blacktop Road could change in the future

## 44 5.5.7 Precinct Actions: Blacktop Road Precinct (BT) Actions

#### Key Project B: Town Gateways Project

- \_Commission the design for the west and east sections of Blacktop Road that act as 'gateways' into One Tree Hill
- \_The western section is from 100 m west of the 50 kmph signs to 16 Blacktop Road where Key Project A commences
- \_The eastern section is from 100 m east of the 50 kmph signs to the intersection of Blacktop Road with Cross Hill Road where key Project B commences
- \_These sections of Blacktop road form the experience of 'arriving' at One Tree Hill. These points are key 'gateways' that influence town character, way finding and traffic speed.
- \_The design strategies need to respond to the fact that the act of arriving is a movement and therefore stretches of street, rather than static points can contribute to gateway elements.
- \_Gateway designs should aim to improve the quality of the arrival, particularly for pedestrians and cyclists and well as enhancing the appearance and character of One Tree Hill.
- \_The approach to existing vegetation and the proposed planting design must respond to Bush fire risk management principles. Particularly that it must be easy to manage ground based fuel loads and design low planting so as not to create a continuous line of fuel.
- \_Design strategies that include creative sculptural signage elements celebrating the unique character and history of One Tree Hill, while being durable and low maintenance are encouraged.
- $\_$  Coordinate the Town Gateway Project design with the design for the Town Centre Streetscape Upgrade











\_Examples of creative signs and gateway elements from Joondalup WA, Chapman Valley WA, Ararat Vic, New Haven WA, Parndana SA and hardy street landscaping

Element Location

## 05\_\_\_\_Urban Design Framework





Planting





Fig 5.18\_ Western gateway today





A key aim of the Urban Design Framework is to identify specific actions and importantly how and when each action is to be instigated and achieved. To assist in effective implementation of the framework actions each action has been considered in terms of what type or types of activities are needed to achieve the action.

Often actions will involve more than one step or activity to work towards the end aim. Identifying these sub steps up front will mean appropriate planning and time frames can be applied to an action to ensure it is achieved over time.

As the framework is made up of multiple actions across the identified precincts it is important to clearly priorities these. The following page explains the thinking behind how the actions have been prioritised and also estimated time frames for achievement 'on the ground'.

It is important to recognise that while Council will drive the implementation of the urban design framework, other key stakeholders play very important roles in contributing to the realisation and success of specific actions. Where a stakeholder is considered to play a central role to achieving an action they have been identified.

#### **Action Categories**

#### Design/Technical Development

- \_Involves either investigation and/or resolution of a technical issue impacting on an action or preparation of a detailed design to achieve an action
- \_Often the first step in commencing an action that will ultimately be delivered through physical construction

#### Capital Works

\_Physical construction work to council assets such as infrastructure, streets and parks

### DPA Development Plan Amendment

- \_Involves Council making a change or addition to its Development Plan to influence private development.
- \_DPA's involve a formal public notification and consultation process in their own right

#### Liaison with others

\_Council approaching, discussing and/or negotiating with organisations or individuals such as the state government, specific community groups (e.g. sports clubs), land owners or local businesses

#### Other Council Program

\_A number of council's other programs may be able to contribute to some of the actions.

#### **Priority Categories**

### 1 First Priority

\_Major impact on the existing town – in terms of facilities, amenity, character

and/or

\_Key design, investigation, planning work needed to be undertaken now for future

and/or

- \_Easy to deliver action to commence work 'on the ground'
- \_Ideally all first priorities are commenced within 2 years and complete within 4 years

#### 2 Second Priority

- \_Key action but not highest impact and/or
- \_Addresses an issue that is not yet a major issue
- \_Ideally all Second priorities are commenced within 4 years and complete within 7 years

## 3 Third Priority

\_Not as significant an impact on the whole town - more a local/ specific outcome

and/or

- \_Not required until future longer term development happens and/or
- \_Addressing a predicted future issue that is yet to occur
- \_Ideally all third priorities are commenced within 7 to 10 years

## As Relevant Priority

- \_Achievement of action relates to instigation by others
- \_For example an action requires a private individual to instigate plans to develop a site before council can actively engage to achieve the desired outcome.

Key Stakeholders

49

DTEI Department of Transport, Energy and Infrastructure
PSA Planning SA (part of Department of Planning & Local Govt)
Com Community of Virginia, including community groups
L0 Land Owners
B0 Business Owners

### **Estimated Time frame Categories**

S Short Term 1-3 yearsM Medium Term 4-6 yearsL Long Term 7-10 years



50

## Implementation Table by Precinct

CODE	PRECINCT & ACTIONS		AC	CTION CA	TEGORY	KEY		ESTIMATED	
		Design/ Technical Developmen	Capital Works nt	DPA	Liaison with others	Other Council Program	STAKEHOLDERS		TIME FRAME
ER	Eastern Established Residential Precinct								
ER.1	Enhance Precolumb Road Pedestrian Route		✓		✓		LO	2	S to M
ER.2	Jordan Drive Pedestrian Route		✓					2	S
ER.3	Local Park Improvements	✓	✓					3	М
ER.4	Pedestrian Link Improvements		✓				Com	2	М
WR	Western Established Residential Precinct								
WR.1	Enhance Open Space Corridor Pedestrian Link to McGilp Road	✓	✓					1	S
WR.2	Improve Stormwater Management	✓	✓		✓	✓	Com	2	S to M
WR.3	Enhance Open Space Corridor Pedestrian Link to Sports Facilities & School	✓	✓					2	StoM
WR.4	Introduce Facilities at Key Vantage Point	✓	✓					3	S to M
WR.5	Plant Shady Street Trees Along Rose Ave Footpath		✓		✓		LO	3	M to L
WR.6	Construct Footpath along Lorna Courts eastern verge		✓					3	M to L

## Implementation Table by Precinct continued

CODE	PRECINCT & ACTIONS		AC	CTION C	ATEGORY	KEY		ESTIMATED		
		Design/ Technical Developmen	Capital DPA Works t		Liaison with others	Other Council Program	STAKEHOLDERS		TIME FRAME	
SS	Sport & School									
SS.1	Review Oval Drainage & Irrigation	✓	✓		✓			1	S to M	
SS.2	Enhance Open Space Corridor Pedestrian Link to McGilp Road	✓	✓					2	S to M	
SS.3	Introduce a bmx bike circuit to complement existing recreation facilities	t ✓	✓		✓		Com	3	М	
SS.4	Continue Shade Tree edge to Oval		✓				Com	2	S	
SS.5	Review Car Parking Facilities	✓			✓			1	М	
вт	Blacktop Road Precinct									
BT.1	Key Project A: Blacktop Road Streetscape Upgrade	✓	✓		✓		DTEI, PSA	1	S	
BT.2	Key Project B: Blacktop Road Gateways	✓	✓		✓		DTEI, PSA	2	S to M	
MG	McGilp Road Precinct									
MG.1	Key Project: McGilp Road Streetscape Upgrade	✓	✓					1	S to M	
MG.2	Investigate Improving Multi use Trail along northern McGilp Rd to Gawler-One Tree Hill Road	✓				✓	Com	3	М	

52

## Implementation Table by Priority

PRIORITY	PRECINCT & ACTIONS	CODE		AC	TION C	KEY	ESTIMATED		
			Design/ Technical Developmen	Capital Works t	DPA	Liaison with others	Other Council Program	STAKEHOLDERS	TIME FRAME
1	Key Project: McGilp Road Streetscape Upgrade	MG.1	<b>√</b>	✓					StoM
1	Key Project A: Blacktop Road Streetscape Upgrade	BT.1	✓	✓		✓		DTEI, PSA	S
1	Enhance Open Space Corridor Pedestrian Link to McGilp Road	WR.1	✓	✓					S
1	Review Oval Drainage & Irrigation	SS.1	✓	✓		✓			StoM
1	Review Car Parking Facilities	SS.5	✓			✓			M
2	Enhance Precolumb Road Pedestrian Route	ER.1		✓		✓		LO	S to M
2	Jordan Drive Pedestrian Route	ER.2		✓					S
2	Pedestrian Link Improvements	ER.4		✓				Com	М
2	Improve Stormwater Management	WR.2	✓	✓		✓	✓	Com	S to M
2	Enhance Open Space Corridor Pedestrian Link to Sports Facilities & School	WR.3	✓	✓					S to M

## Implementation Table by Priority continued

PRIORITY	PRECINCT & ACTIONS	CODE		ACTION C	ATEGORY		· · ·	ESTIMATED
			Design/ Technical Developmen	Capital DPA Works t	Liaison with others	Other Council Program	STAKEHOLDERS 1	TIME FRAME
2	Enhance Open Space Corridor Pedestrian Link to McGilp Road	SS.2	✓	✓				S to M
2	Continue Shade Tree edge to Oval	SS.4		✓			Com	S
2	Key Project B: Blacktop Road Gateways	BT.2	✓	✓	✓		DTEI, PSA	S to M
3	Local Park Improvements	ER.3	✓	✓				М
3	Introduce Facilities at Key Vantage Point	WR.4	✓	<b>√</b>				S to M
3	Plant Shady Street Trees Along Rose Ave Footpath	WR.5		<b>√</b>	✓		LO	M to L
3	Construct Footpath along Lorna Courts eastern verge	WR.6		<b>√</b>				M to L
3	Introduce a bmx bike circuit to complement existing recreation facilities	nt <b>SS.3</b>	✓	<b>√</b>	✓		Com	М
3	Investigate Improving Multi use Trail along northern McGilp Rd to Gawler-One Tree Hil Road		✓			✓	Com	М





#### 07 Conclusion

The aim of this Urban Design Framework is to stimulate positive change and set out a long term strategic vision for One Tree Hill that responds to the state government directions of growth and builds on the positives of the existing town.

The framework outlines specific actions that are achievable over time and together will work to achieve the high level strategies that set the vision for the future of One Tree Hill.

This Urban Design Framework is a key document for Council in guiding any future development, establishing land use policies and the strategic implementation of capital works improvement projects for One Tree Hill. It is an important first step in the ongoing BLUEPRINT Townships initiative.

Commitment from council to implementing the framework, along with involvement from key stakeholders such as state government, the community, business and land owners is fundamental to translating the framework from the page into a physical reality on the ground for One Tree Hill.